Redistricting

Board Briefing #4 November 16, 2021



PERSONAL | PASSIONATE | PROGRESSIVE



Agenda

- 1. Expected Outcome
- 2. Maps
- 3. School Board Discussion & Consensus
- 4. Next Steps



Expected Outcome

Timeline



Month LCSD - Go with County

September	 County released the data and map to prove the need to redistrict, based on 2020 U.S. Census Data (Phase I) County initiated Phase II - the process of starting redistricting scenarios
October 5 th	 Board Briefing #1 to discuss 2020 Census Data and need to redistrict
October 19 th	 Board Briefing #2 to discuss Lee County Maps
November 2nd	Community Group Presentations at Board Action Meeting
*November 3rd	 Board Briefing #3 -Consensus on Map Option Outcome: Consensus to use one of the County Maps
*November 16th	 Board Briefing #4- Consensus on Specific Map Option
December 7th	Public Hearing & Adopt map in Board Action Meeting



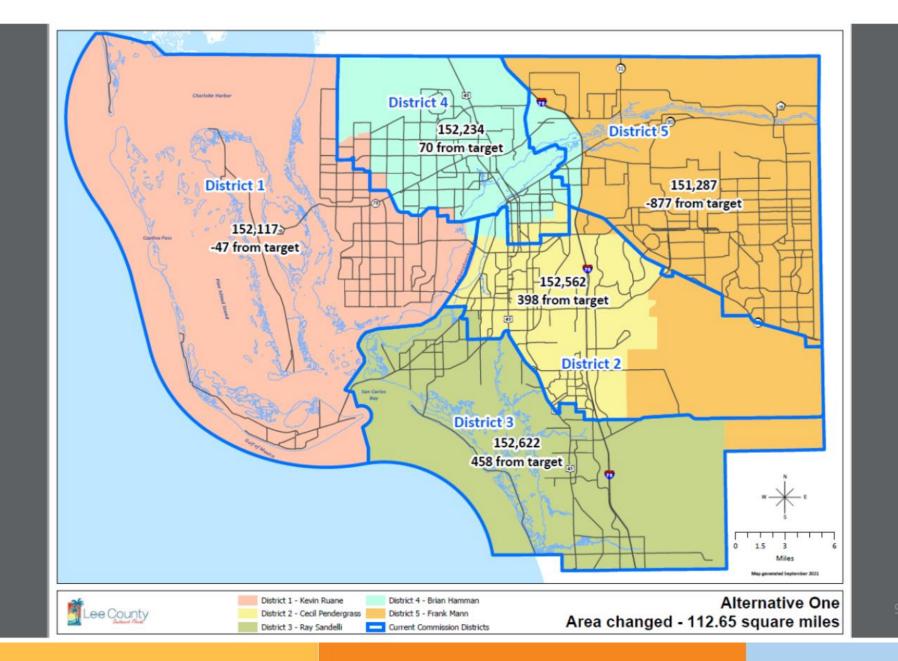
Lee County Maps

Lee County Dynamic Maps Link











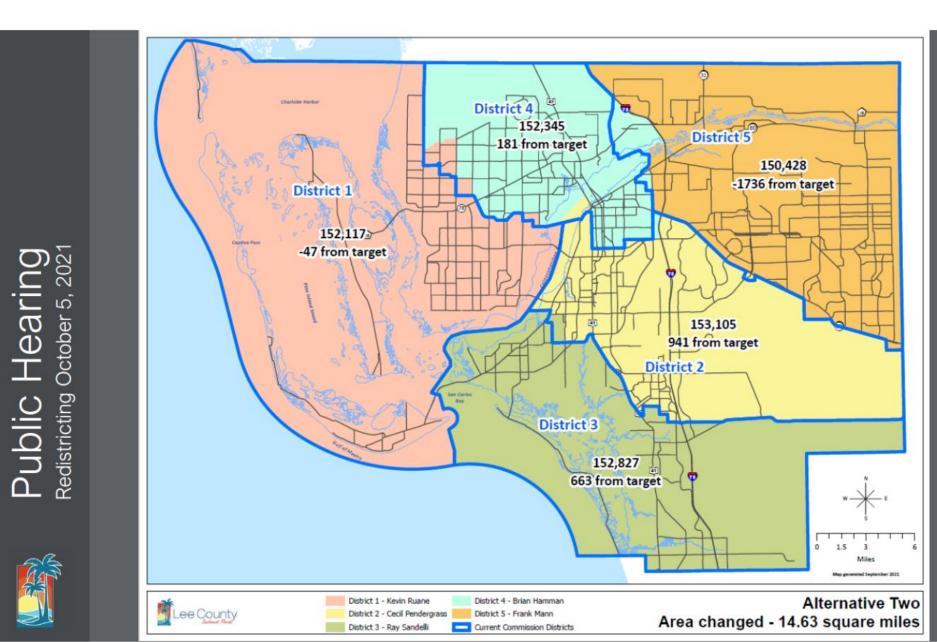
}



Strengths	Challenges
- Close to equal population.	 Split up Ft Myers and Lehigh into multiple districts. District 5 is large area. Includes areas outside Lehigh that are not like groups. Large and not same focus. District 1 is massive.





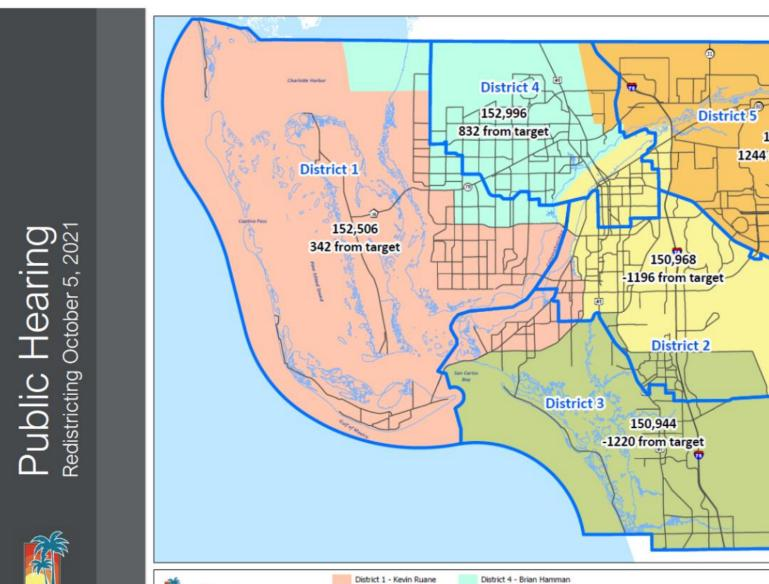




Strengths	Challenges
Stays close to current Boundaries Does not seem to separate communities on interest Follows I75	Crosses river Connect Ft Myers with Cape Coral Divides Ft Myers into multiple Districts







District 2 - Cecil Pendergrass

District 3 - Ray Sandelli

District 5 - Frank Mann

Current Commission Districts

Lee County

Alternative Three Area changed - 92.83 square miles

) 1.5 3 Miles Map generated September 2021

153,408 1244 from target

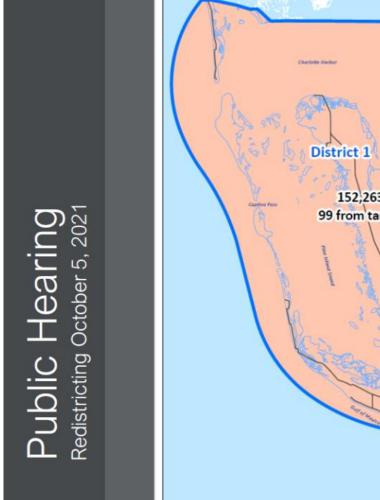
a I

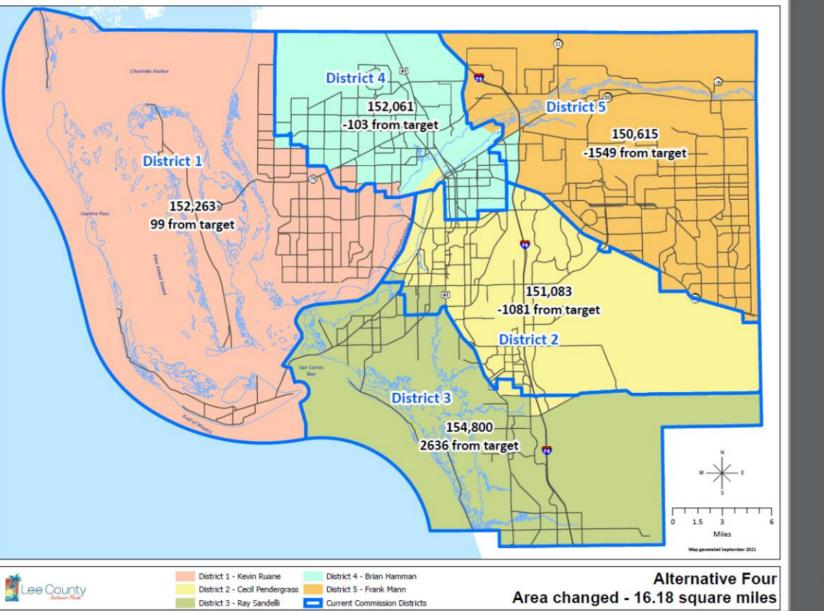


Strengths	Challenges
 Ft Myers is together Lehigh is together District 5 southern boundary is 82 Cape is going to be in more than 1 District 	 How far over District 5 goes to the west— crosses 75 District 1 crosses river Cape is very different in this map District 4 takes a large part of Central Cape Coral Would like to see if the west section of District 5 from 175 was in District 4 Off Balancethree Districts are over and 2 are well under District 2 and 3 has areas of significant growth—may not make it to the next Census because of this.







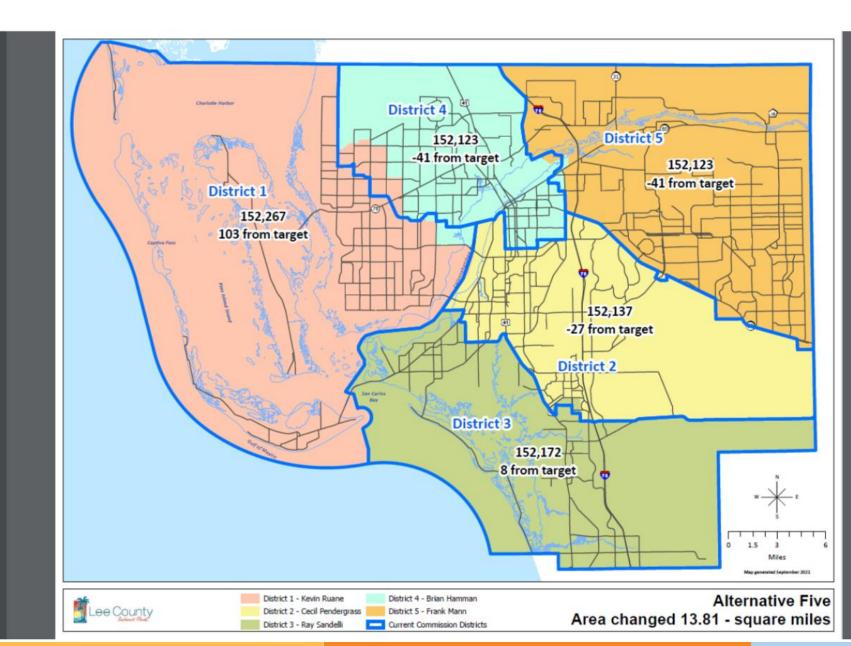




Strengths	Challenges
 Close to current boundaries Man-made boundaries are adhered to District 4 is a diverse population 	Ft Myers crosses riverDistrict 5 cross I75







Public Hearing Redistricting October 5, 2021

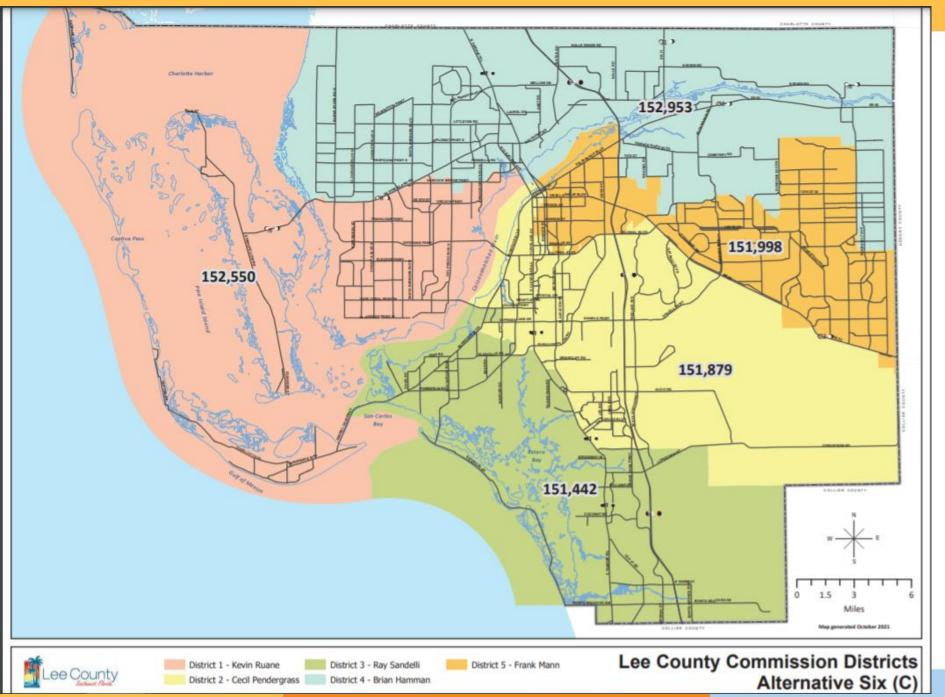


17



Strengths	Challenges
 Current boundaries are not much different Corkscrew used as boundary 	 West of 75 is in District 5 Tice is in District 5 Established borders are not used—75, 82, 41 Ft Myers is on other side of bridge



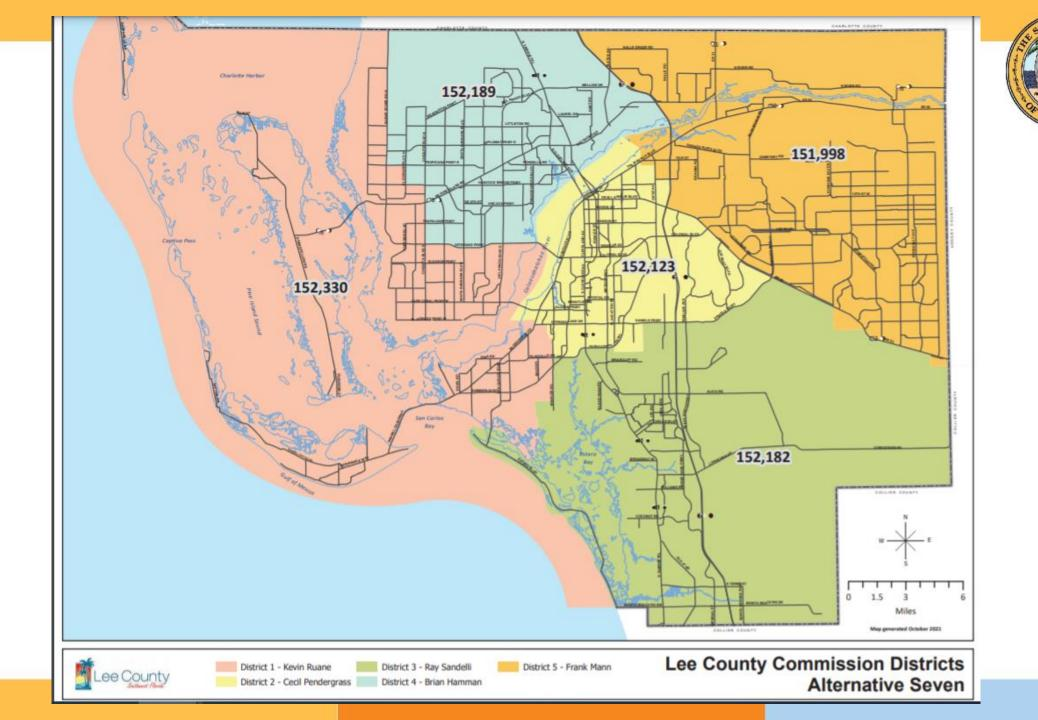






Strengths	Challenges







Strengths	Challenges



School Board Discussion & Consensus



Consensus

• Select one of the County Maps



*Public Hearing, Adoption at Action Meeting on December 7, 2021



PERSONAL | PASSIONATE | PROGRESSIVE



Questions